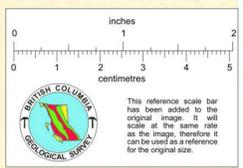
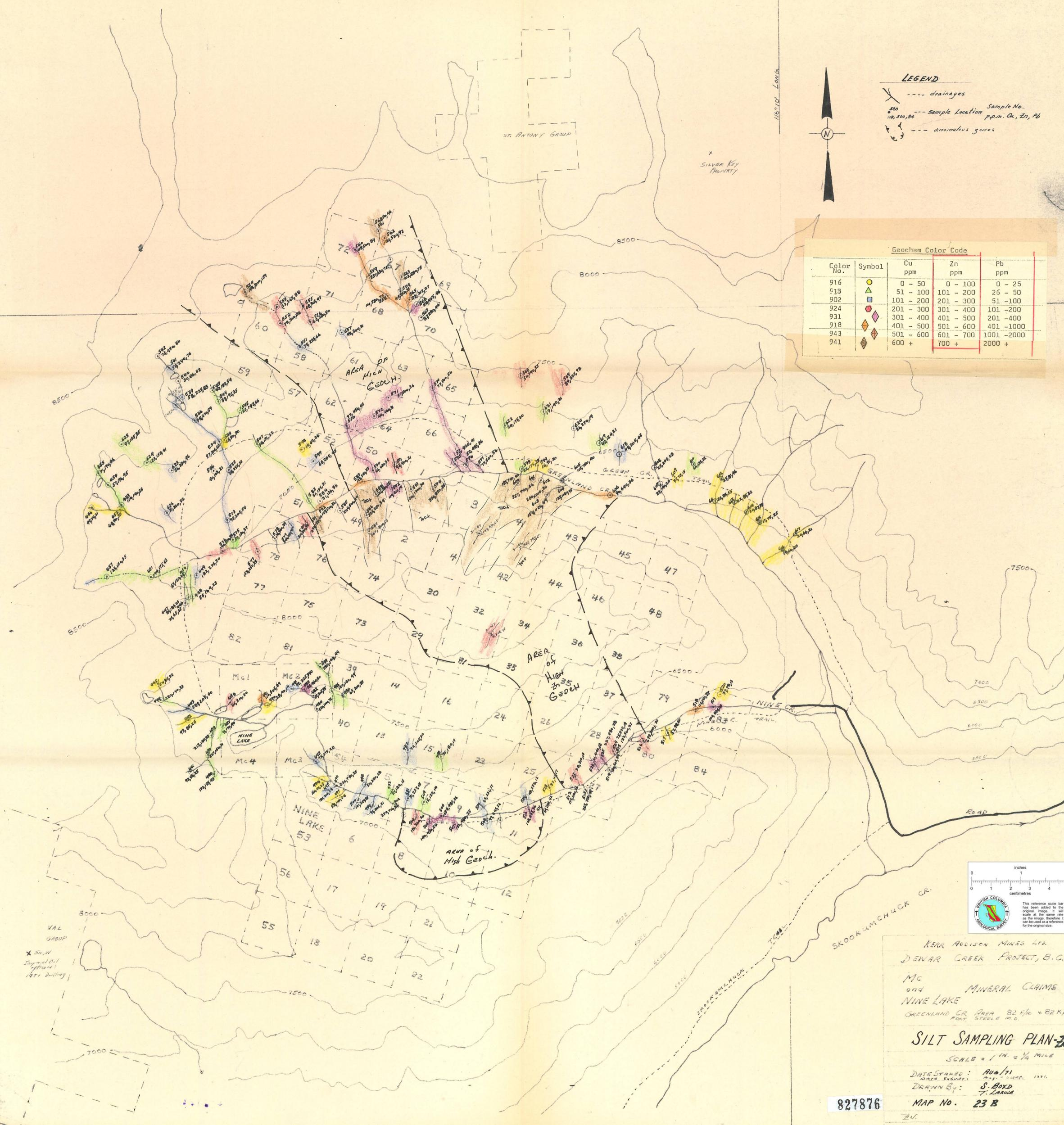
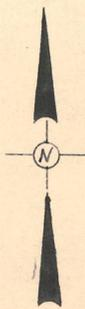


LEGEND

- drainages
- Sample Location Sample No. p.p.m. Cu, Zn, Pb
- anomalous zones

Geochem Color Code				
Color No.	Symbol	Cu ppm	Zn ppm	Pb ppm
916		0 - 50	0 - 100	0 - 25
913		51 - 100	101 - 200	26 - 50
902		101 - 200	201 - 300	51 - 100
924		201 - 300	301 - 400	101 - 200
931		301 - 400	401 - 500	201 - 400
918		401 - 500	501 - 600	401 - 1000
943		501 - 600	601 - 700	1001 - 2000
941		600 +	700 +	2000 +



KERR ADOLSON MINES LTD.
 DEWAR CREEK PROJECT, B.C.
 MC
 and MINERAL CLAIMS
 NINE LAKE
 GREENLAND CR AREA 82 H/6 + 82 K/1
 PLAN SCALE 1/4" = 1/4 MILE
 DATE STAMPED: AUG 71
 DRAWN BY: S. BOYD
 MAP No. 23 B
 ZU

827876