

19790-88 Ave. R.R.4 Langley,B.C. V3A4P7 530-7772

OVERBURDEN DRILLING LOG

SAMPLE NO.	DRILL HOLE NO.	DATE
SAMPLE DEPTH	SAMPLERS	CONTRACT
LINE	STATION	LOCATION

SAMPLE DESCRIPTION

COLOUR	
TEXTURE	
SOIL TYPE	
FRAGMENTS	
MINERALOXIDE	

DRILLING TIME

POINT STARTED

SAMPLER STARTED

POINT STOPPED

SAMPLER STOPPED

POINT EXTRACTED

SAMPLER EXTRACTED

672291 Bin Claim Group



19790-88 Ave. R.R.4 Langley,B.C. V3A4P7 530-7772

OVERBURDEN DRILLING LOG

SAMPLE NO.	DRILL HOLE NO.	DATE
SAMPLE DEPTH	SAMPLERS SBP	CONTRACT 79-45
LINE	STATION	LOCATION SMB

SAMPLE DESCRIPTION

COLOUR	brown
TEXTURE	
SOIL TYPE	some soil -chy
FRAGMENTS	angular .
MINERALOXIDE	

DRILLING TIME

POINT STARTED

SAMPLER STARTED

POINT STOPPED

SAMPLER STOPPED

POINT EXTRACTED

SAMPLER EXTRACTED



19790-88 Ave. R.R.4 Langley,B.C. V3A4P7 530-7772

OVERBURDEN DRILLING LOG

SAMPLE NO.	DRILL HOLE NO.	DATE Nov 3/29
SAMPLE DEPTH	SAMPLERS GBP	CONTRACT
LINE	STATION	LOCATION

SAMPLE DESCRIPTION

COLOUR	brown - Dark	
TEXTURE	fine grained	
SOIL TYPE	Sore clan.	
FRAGMENTS	-large - anoular	
MINERALOXIDE		

DRILLING TIME

POINT STARTED

SAMPLER STARTED

POINT STOPPED

SAMPLER STOPPED


POINT EXTRACTED

SAMPLER EXTRACTED



19790-88 Ave. R.R.4 Langley, B.C. V3A4P7 530-7772

OVERBURDEN DRILLING LOG



SAMPLE DESCRIPTION

COLOUR	Brown
TEXTURE	
SOIL TYPE	clay - some residual
FRAGMENTS	rounded 1 traylor
MINERALOXIDE	

DRILLING TIME

POINT STARTED

SAMPLER STARTED

POINT STOPPED

SAMPLER STOPPED

POINT EXTRACTED

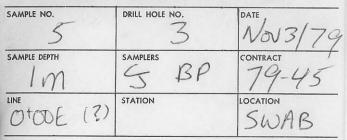
SAMPLER EXTRACTED

- may have hit bedrock.



19790-88 Ave. R.R.4 Langley, B.C. V3A4P7 530-7772

OVERBURDEN DRILLING LOG



SAMPLE DESCRIPTION

COLOUR	grey brown
TEXTURE	fine avain
SOIL TYPE	
FRAGMENTS	
MINERALOXIDE	

DRILLING TIME

POINT STARTED

SAMPLER STARTED

POINT STOPPED

SAMPLER STOPPED

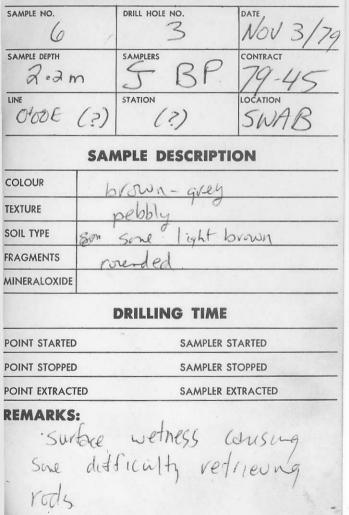
POINT EXTRACTED

SAMPLER EXTRACTED

SAMPLE TAKEN in Wet surappy area



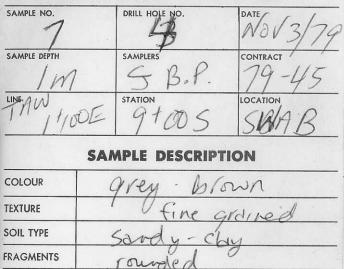
19790-88 Ave. R.R.4 Langley,B.C. V3A4P7 530-7772





19790-88 Ave. R.R.4 Langley,B.C. V3A4P7 530-7772

OVERBURDEN DRILLING LOG



MINERALOXIDE

DRILLING TIME

POINT STARTED

SAMPLER STARTED

POINT STOPPED

SAMPLER STOPPED

POINT EXTRACTED

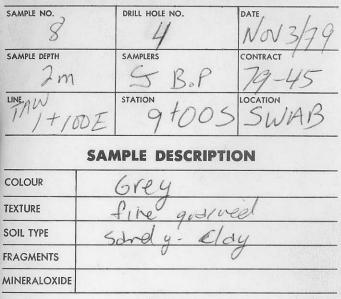
SAMPLER EXTRACTED

rood doulling **REMARKS:**



19790-88 Ave. R.R.4 Langley,B.C. V3A4P7 530-7772

OVERBURDEN DRILLING LOG



DRILLING TIME

POINT STARTED

SAMPLER STARTED

POINT STOPPED

SAMPLER STOPPED

POINT EXTRACTED

SAMPLER EXTRACTED

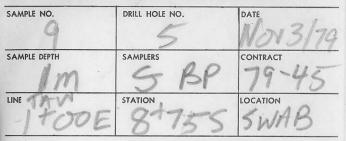
REMARKS:

difficulty retrieving Supple - had to use hydraulic Jack



19790-88 Ave. R.R.4 Langley,B.C. V3A4P7 530-7772

OVERBURDEN DRILLING LOG



SAMPLE DESCRIPTION

COLOUR	grey -black	
TEXTURE	Nora fileasin	
SOIL TYPE		
FRAGMENTS	march	
MINERALOXIDE	· · ·	

DRILLING TIME

501

roch

POINT STARTED

SAMPLER STARTED

POINT STOPPED

SAMPLER STOPPED

POINT EXTRACTED

SAMPLER EXTRACTED

mideralizat



no.



19790-88 Ave. R.R.4 Langley,B.C. V3A4P7 530-7772

OVERBURDEN DRILLING LOG

SAMPLE NO.	DRILL HOLE NO.	DATE Nov3/7C
SAMPLE DEPTH	SAMPLERS	CONTRACT
LINE THOSE	STATION 8355	SWAB

SAMPLE DESCRIPTION

COLOUR	Glep. brown	
TEXTURE	fire arowed	
SOIL TYPE	Sandy	
FRAGMENTS	Alizar	
MINERALOXIDE	1	

DRILLING TIME

POINT STARTED

SAMPLER STARTED

POINT STOPPED

SAMPLER STOPPED

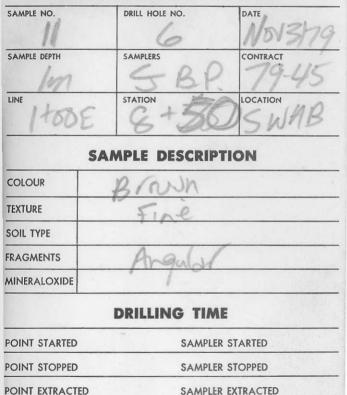
POINT EXTRACTED

SAMPLER EXTRACTED



19790-88 Ave. R.R.4 Langley,B.C. V3A4P7 530-7772

OVERBURDEN DRILLING LOG





19790-88 Ave. R.R.4 Langley,B.C. V3A4P7 530-7772

OVERBURDEN DRILLING LOG

SAMPLE NO.	DRILL HOLE NO.	DATE NOV479
SAMPLE DEPTH	SAMPLERS SBP	CONTRACT 79-45
LINE AW HOOF	STATION 8305	SWAB

SAMPLE DESCRIPTION

COLOUR	Brown
TEXTURE	fire adred
SOIL TYPE	Sindy - a some verident
FRAGMENTS	groubr.
MINERALOXIDE	

DRILLING TIME

POINT STARTED

SAMPLER STARTED

OINT STOPPED

SAMPLER STOPPED

OINT EXTRACTED


SAMPLER EXTRACTED

swipce rock cousing



19790-88 Ave. R.R.4 Langley,B.C. V3A4P7 530-7772

OVERBURDEN DRILLING LOG



SAMPLE DESCRIPTION

COLOUR	grey brown
TEXTURE	five godin
SOIL TYPE	wet day
FRAGMENTS	traular
MINERALOXIDE	. /

DRILLING TIME

POINT STARTED

SAMPLER STARTED

POINT STOPPED

SAMPLER STOPPED

POINT EXTRACTED

SAMPLER EXTRACTED

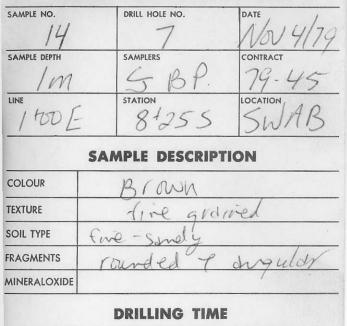
REMARKS:

ARKS: hit boulders - great difficulty recovering rods - 2 rods damaged



19790-88 Ave. R.R.4 Langley,B.C. V3A4P7 530-7772

OVERBURDEN DRILLING LOG



POINT STARTED

SAMPLER STARTED

POINT STOPPED

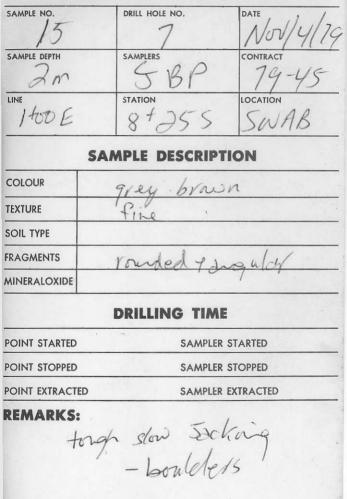
SAMPLER STOPPED

POINT EXTRACTED

SAMPLER EXTRACTED

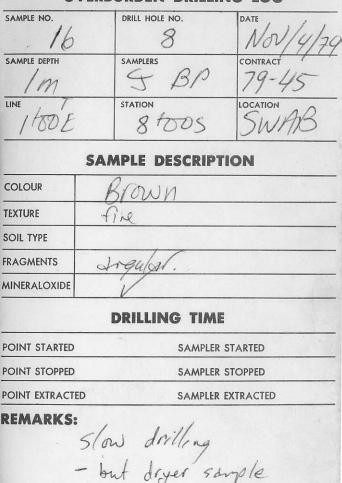


19790-88 Ave. R.R.4 Langley,B.C. V3A4P7 530-7772



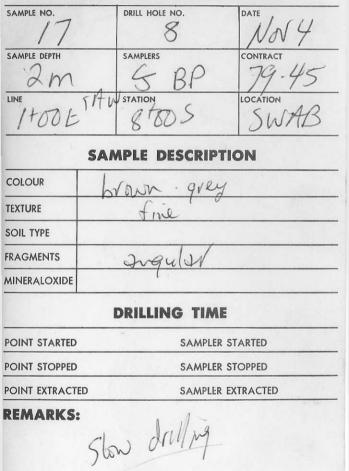


19790-88 Ave. R.R.4 Langley,B.C. V3A4P7 530-7772





19790-88 Ave. R.R.4 Langley,B.C. V3A4P7 530-7772

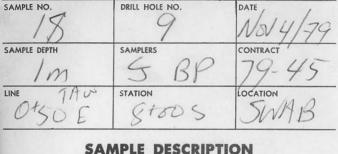




BEMA INDUSTRIES | TD-

19790-88 Ave B B 4 Langley, B.C. V3A4P7 530-7772

OVERBURDEN DRILLING LOG



COLOUR	Rrawn -grey
TEXTURE	mainty tock
SOIL TYPE	fine sidin
FRAGMENTS	Jugular
MINERALOXIDE	

DRILLING TIME

POINT STARTED

SAMPLER STARTED

POINT STOPPED

SAMPLER STOPPED

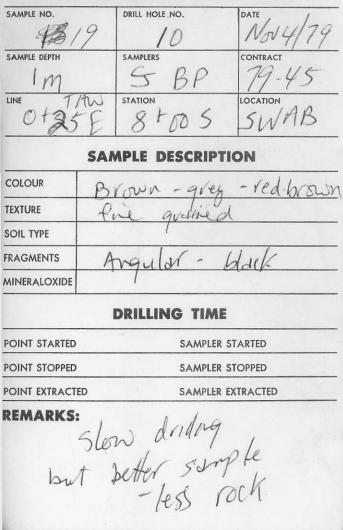
POINT EXTRACTED

SAMPLER EXTRACTED

REMARKS: surface rock prevented deeper puetration - little soil

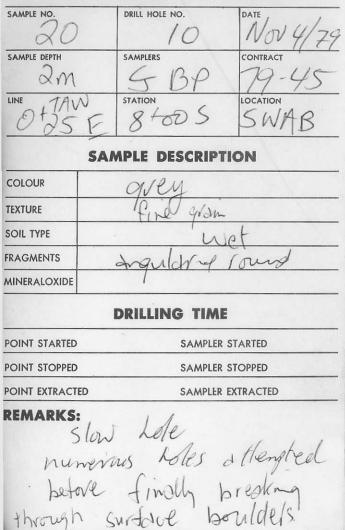


19790-88 Ave. R.R.4 Langley,B.C. V3A4P7 530-7772






19790-88 Ave. R.R.4 Langley,B.C. V3A4P7 530-7772





19790-88 Ave. R.R.4 Langley,B.C. V3A4P7 530-7772

OVERBURDEN DRILLING LOG



SAMPLE DESCRIPTION

COLOUR	grey-brown
TEXTURE	fire-pebble
SOIL TYPE	some chy - wet
FRAGMENTS	angular - black
MINERALOXIDE	

DRILLING TIME

POINT STARTED

SAMPLER STARTED

POINT STOPPED

SAMPLER STOPPED

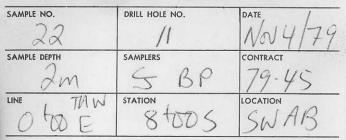
POINT EXTRACTED

SAMPLER EXTRACTED




19790-88 Ave. R.R.4 Langley,B.C. V3A4P7 530-7772

OVERBURDEN DRILLING LOG



SAMPLE DESCRIPTION



DRILLING TIME

POINT STARTED

SAMPLER STARTED

POINT STOPPED

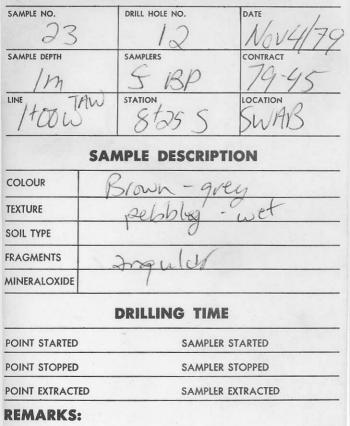
SAMPLER STOPPED

POINT EXTRACTED

SAMPLER EXTRACTED

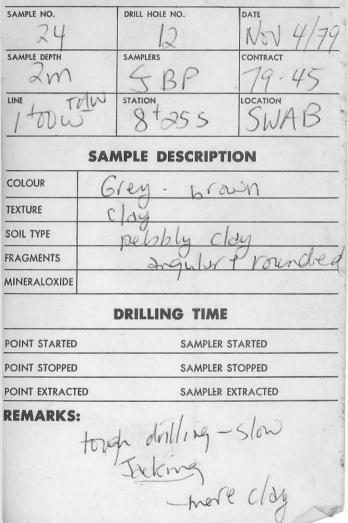


19790-88 Ave. R.R.4 Langley,B.C. V3A4P7 530-7772





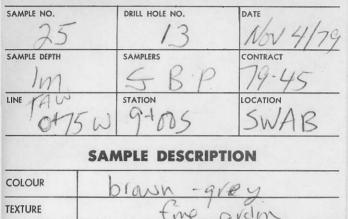
19790-88 Ave. R.R.4 Langley,B.C. V3A4P7 530-7772





19790-88 Ave. R.R.4 Langley,B.C. V3A4P7 530-7772

OVERBURDEN DRILLING LOG



DRILLING TIME

POINT STARTED

SOIL TYPE FRAGMENTS

SAMPLER STARTED

POINT STOPPED

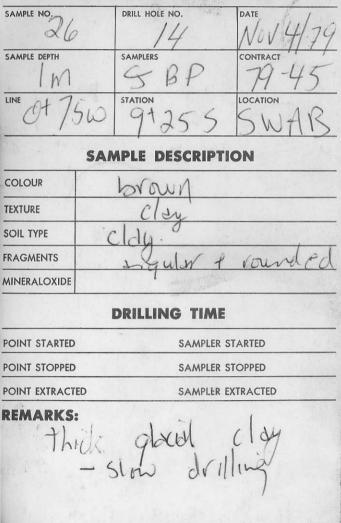
SAMPLER STOPPED

POINT EXTRACTED

SAMPLER EXTRACTED

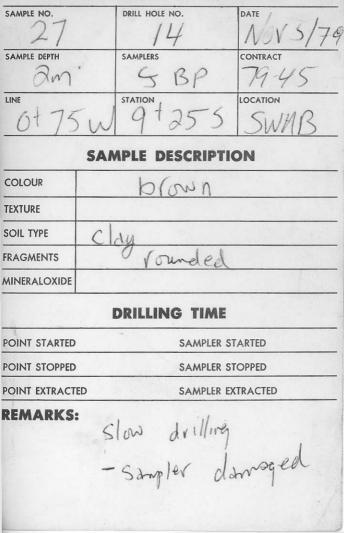


19790-88 Ave. R.R.4 Langley,B.C. V3A4P7 530-7772



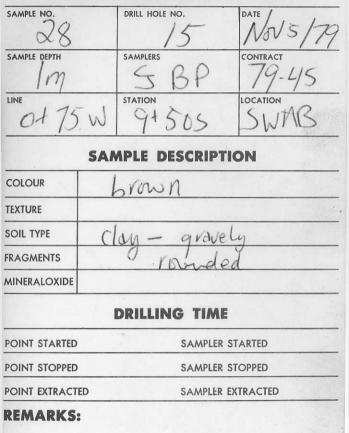


19790-88 Ave. R.R.4 Langley,B.C. V3A4P7 530-7772






19790-88 Ave. R.R.4 Langley,B.C. V3A4P7 530-7772






19790-88 Ave. R.R.4 Langley,B.C. V3A4P7 530-7772

OVERBURDEN DRILLING LOG



SAMPLE DESCRIPTION



DRILLING TIME

POINT STARTED

SAMPLER STARTED

POINT STOPPED

SAMPLER STOPPED

POINT EXTRACTED

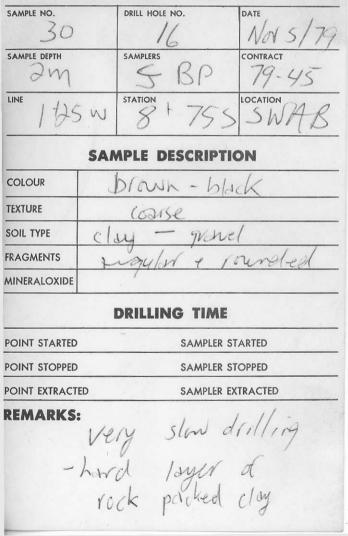
SAMPLER EXTRACTED

REMARKS:

Slow drilling " rock



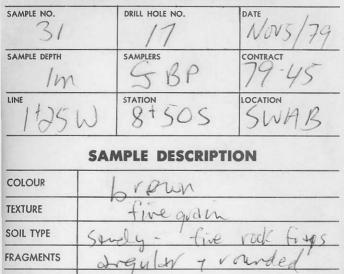
19790-88 Ave. R.R.4 Langley,B.C. V3A4P7 530-7772





19790-88 Ave. R.R.4 Langley, B.C. V3A4P7 530-7772

OVERBURDEN DRILLING LOG



MINERALOXIDE

DRILLING TIME

POINT STARTED

SAMPLER STARTED

POINT STOPPED

SAMPLER STOPPED

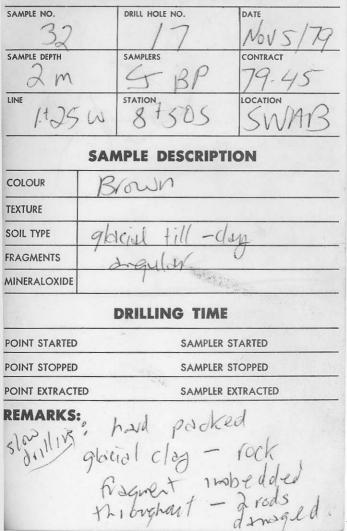
POINT EXTRACTED

SAMPLER EXTRACTED

clay ho sign of

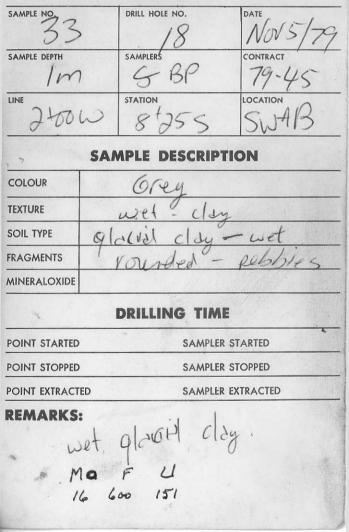


19790-88 Ave. R.R.4 Langley,B.C. V3A4P7 530-7772





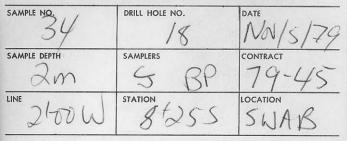
19790-88 Ave. R.R.4 Langley,B.C. V3A4P7 530-7772



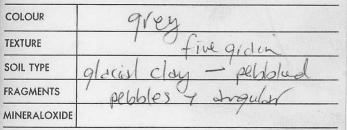


19790-88 Ave. R.R.4 Langley, B.C. V3A4P7 530-7772

OVERBURDEN DRILLING LOG



SAMPLE DESCRIPTION



DRILLING TIME

POINT STARTED

SAMPLER STARTED

POINT STOPPED

SAMPLER STOPPED

POINT EXTRACTED

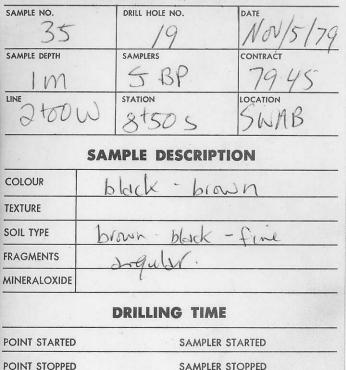
SAMPLER EXTRACTED

REMARKS: Slow hard pack day drilling 590 7.5



19790-88 Ave. R.R.4 Langley,B.C. V3A4P7 530-7772

OVERBURDEN DRILLING LOG



SAMILLER STOTTED

POINT EXTRACTED

SAMPLER EXTRACTED

REMARKS:

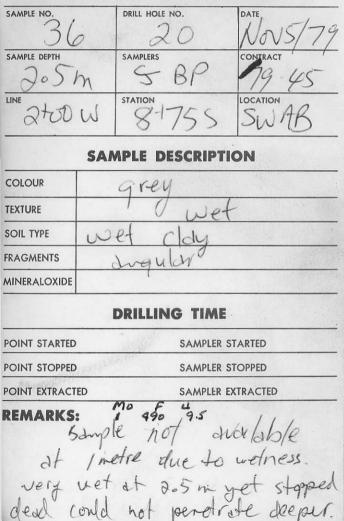
no sim

day

Mo F 1 470 470 131



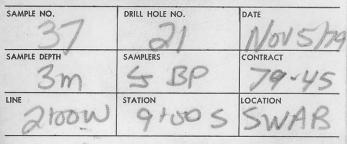
19790-88 Ave. R.R.4 Langley,B.C. V3A4P7 530-7772





19790-88 Ave. R.R.4 Langley,B.C. V3A4P7 530-7772

OVERBURDEN DRILLING LOG



SAMPLE DESCRIPTION

COLOUR	gyru'	2
TEXTURE	1	
SOIL TYPE	clay - pepphes	
FRAGMENTS	pebbles y moun	Loren
MINERALOXIDE		

DRILLING TIME

POINT STARTED

SAMPLER STARTED

POINT STOPPED

SAMPLER STOPPED

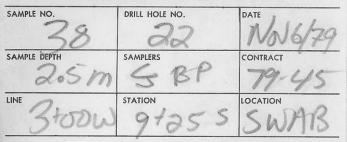
POINT EXTRACTED

SAMPLER EXTRACTED



19790-88 Ave. R.R.4 Langley,B.C. V3A4P7 530-7772

OVERBURDEN DRILLING LOG



SAMPLE DESCRIPTION

COLOUR	Grey-black		
TEXTURE	0		
SOIL TYPE	Clark		
FRAGMENTS	ble signist		
MINERALOXIDE			

DRILLING TIME

POINT STARTED

SAMPLER STARTED

POINT STOPPED

SAMPLER STOPPED

POINT EXTRACTED

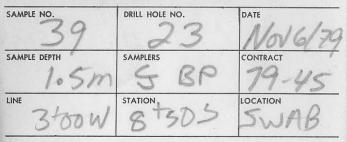
SAMPLER EXTRACTED

e in al Call Adala



19790-88 Ave. R.R.4 Langley,B.C. V3A4P7 530-7772

OVERBURDEN DRILLING LOG



SAMPLE DESCRIPTION

COLOUR	aver brown	
TEXTURE	10.	
SOIL TYPE		
FRAGMENTS	angular	
MINERALOXIDE	1	

DRILLING TIME

widespresd

POINT STARTED

SAMPLER STARTED

POINT STOPPED

SAMPLER STOPPED

POINT EXTRACTED

SAMPLER EXTRACTED

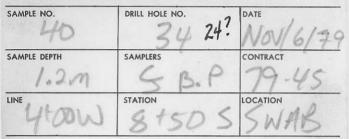
Sul

1.1.5



19790-88 Ave. R.R.4 Langley,B.C. V3A4P7 530-7772

OVERBURDEN DRILLING LOG



SAMPLE DESCRIPTION

COLOUR	brown		
TEXTURE	five about		
SOIL TYPE	some day - brown		
FRAGMENTS	drailed .		
MINERALOXIDE			

DRILLING TIME

000

POINT STARTED

SAMPLER STARTED

POINT STOPPED

SAMPLER STOPPED


POINT EXTRACTED

SAMPLER EXTRACTED



19790-88 Ave. R.R.4 Langley,B.C. V3A4P7 530-7772

OVERBURDEN DRILLING LOG



SAMPLE DESCRIPTION

COLOUR	brain
TEXTURE	
SOIL TYPE	- wet pepply class
FRAGMENTS	angular of grandled
MINERALOXIDE	7

DRILLING TIME

POINT STARTED

SAMPLER STARTED

POINT STOPPED

SAMPLER STOPPED

POINT EXTRACTED

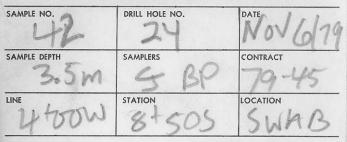
SAMPLER EXTRACTED

wet



19790-88 Ave. R.R.4 Langley,B.C. V3A4P7 530-7772

OVERBURDEN DRILLING LOG



SAMPLE DESCRIPTION

COLOUR	brown
TEXTURE	
SOIL TYPE	Clan .
FRAGMENTS	pebbles
MINERALOXIDE	

DRILLING TIME

POINT STARTED

SAMPLER STARTED

POINT STOPPED

SAMPLER STOPPED

POINT EXTRACTED

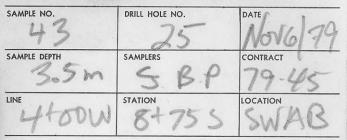
SAMPLER EXTRACTED

wet glacial



19790-88 Ave. R.R.4 Langley,B.C. V3A4P7 530-7772

OVERBURDEN DRILLING LOG



SAMPLE DESCRIPTION

COLOUR	Gley
TEXTURE	0
SOIL TYPE	glacist class
FRAGMENTS	1041-10
MINERALOXIDE	

DRILLING TIME

POINT STARTED

SAMPLER STARTED

POINT STOPPED

SAMPLER STOPPED

POINT EXTRACTED


SAMPLER EXTRACTED

121



19790-88 Ave B B 4 Langley, B.C. V3A4P7 530-7772

OVERBURDEN DRILLING LOG



SAMPLE DESCRIPTION

COLOUR	brown	
TEXTURE		
SOIL TYPE	chu - some	soil
FRAGMENTS	aneular	
MINERALOXIDE		Mary Carl

DRILLING TIME

POINT STARTED

SAMPLER STARTED

POINT STOPPED

SAMPLER STOPPED

POINT EXTRACTED

REMARKS:

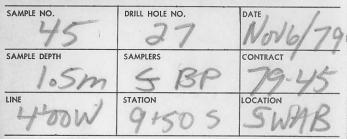
hard packed

soil



19790-88 Ave. R.R.4 Langley,B.C. V3A4P7 530-7772

OVERBURDEN DRILLING LOG



SAMPLE DESCRIPTION

COLOUR	bro	NN	
TEXTURE			
SOIL TYPE	fine	- hard	peled
FRAGMENTS			1
MINERALOXIDE			

DRILLING TIME

POINT STARTED

SAMPLER STARTED

POINT STOPPED

SAMPLER STOPPED


POINT EXTRACTED

SAMPLER EXTRACTED



19790-88 Ave. R.R.4 Langley,B.C. V3A4P7 530-7772

OVERBURDEN DRILLING LOG



SAMPLE DESCRIPTION

COLOUR	brown		
TEXTURE	fine gidin		
SOIL TYPE	sandy - dark brown		
FRAGMENTS	0		
MINERALOXIDE			

DRILLING TIME

POINT STARTED

SAMPLER STARTED

POINT STOPPED

SAMPLER STOPPED

POINT EXTRACTED

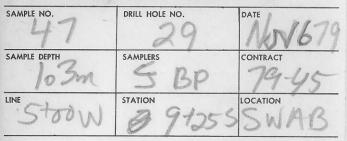
SAMPLER EXTRACTED

shen hard packed



19790-88 Ave. R.R.4 Langley,B.C. V3A4P7 530-7772

OVERBURDEN DRILLING LOG



SAMPLE DESCRIPTION

COLOUR	grey brown		
TEXTURE	10		
SOIL TYPE	wet class		
FRAGMENTS	0		
MINERALOXIDE			

DRILLING TIME

glaci

POINT STARTED

SAMPLER STARTED

POINT STOPPED

SAMPLER STOPPED

POINT EXTRACTED

SAMPLER EXTRACTED



19790-88 Ave. R.R.4 Langley,B.C. V3A4P7 530-7772

OVERBURDEN DRILLING LOG

SAMPLE NO.	DRILL HOLE NO.	DATE NAV679
SAMPLE DEPTH	SAMPLERS SBP	CONTRACT
500W	STATION 97255	LOCATION

SAMPLE DESCRIPTION

COLOUR	grey - brason
TEXTURE	fine ardin
SOIL TYPE	fine wet sindy soil
FRAGMENTS	small pebloby firee Dry
MINERALOXIDE	

DRILLING TIME

POINT STARTED

SAMPLER STARTED

POINT STOPPED

SAMPLER STOPPED

POINT EXTRACTED

SAMPLER EXTRACTED

by rock



19790-88 Ave. R.R.4 Langley,B.C. V3A4P7 530-7772

OVERBURDEN DRILLING LOG

SAMPLE NO. 49	DRILL HOLE NO.	DATE
SAMPLE DEPTH	SAMPLERS SBP	CONTRACT 79-45
Stoo W	STATION 9+005	SWAB

SAMPLE DESCRIPTION

COLOUR	brown
TEXTURE	
SOIL TYPE	fine ardin spralse
FRAGMENTS	swall wind of
MINERALOXIDE	

DRILLING TIME

POINT STARTED

SAMPLER STARTED

POINT STOPPED

SAMPLER STOPPED

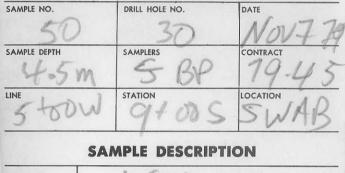
POINT EXTRACTED

SAMPLER EXTRACTED



19790-88 Ave. R.R.4 Langley,B.C. V3A4P7 530-7772

OVERBURDEN DRILLING LOG



COLOUR	brown	
TEXTURE	wet	
SOIL TYPE	fine grained	sandy
FRAGMENTS		đ
MINERALOXIDE		

DRILLING TIME

POINT STARTED

SAMPLER STARTED

POINT STOPPED

SAMPLER STOPPED

POINT EXTRACTED

SAMPLER EXTRACTED

REMARKS:

W



19790-88 Ave. R.R.4 Langley,B.C. V3A4P7 530-7772

OVERBURDEN DRILLING LOG

SAMPLE NO.	DRILL HOLE NO.	DATE
31	31	NN 1149
SAMPLE DEPTH	SAMPLERS	CONTRACT
1.5m	SBP	179-45
LINE	STATION	LOCATION
STOOW	8+755	SNAB

SAMPLE DESCRIPTION

COLOUR	brown
TEXTURE	
SOIL TYPE	five grain
FRAGMENTS	large mould
MINERALOXIDE	

DRILLING TIME

POINT STARTED

SAMPLER STARTED

POINT STOPPED

SAMPLER STOPPED

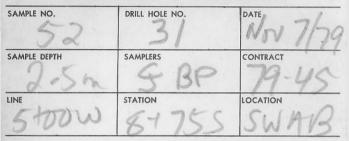
POINT EXTRACTED

SAMPLER EXTRACTED



19790-88 Ave. R.R.4 Langley,B.C. V3A4P7 530-7772

OVERBURDEN DRILLING LOG



SAMPLE DESCRIPTION

COLOUR	bra	Nu	4199255	4-1	Moris	- 6 long
TEXTURE				1		17.6
SOIL TYPE	fine	De	bloks	+ da	Phi	Mar.
FRAGMENTS		1	0	0	1 1	Soll
MINERALOXIDE			in the			

DRILLING TIME

POINT STARTED

SAMPLER STARTED

POINT STOPPED

SAMPLER STOPPED

POINT EXTRACTED





19790-88 Ave. R.R.4 Langley,B.C. V3A4P7 530-7772

OVERBURDEN DRILLING LOG

SAMPLE NO.	DRILL HOLE NO.	DATE
SAMPLE DEPTH	SAMPLERS	CONTRACT 79-45
5-150W	STATION 8755	SWAB

SAMPLE DESCRIPTION

COLOUR	grey
TEXTURE	five grained
SOIL TYPE	
FRAGMENTS	landed & sugals
MINERALOXIDE	

DRILLING TIME

POINT STARTED

SAMPLER STARTED

POINT STOPPED

SAMPLER STOPPED

POINT EXTRACTED

SAMPLER EXTRACTED

REMARKS:

WI



19790-88 Ave. R.R.4 Langley,B.C. V3A4P7 530-7772

OVERBURDEN DRILLING LOG

SAMPLE NO.	DRILL HOLE NO.	Nov 7/29
SAMPLE DEPTH	SAMPLERS GBP	CONTRACT
Ston	STATION 8+755	SWAB

SAMPLE DESCRIPTION

COLOUR	gless - red brown
TEXTURE	fine gudin
SOIL TYPE	some residual
FRAGMENTS	STREN Ingular
MINERALOXIDE	ere l'anne

DRILLING TIME

POINT STARTED

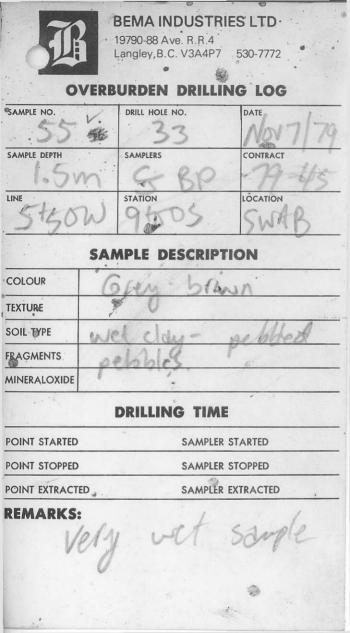
SAMPLER STARTED

POINT STOPPED

SAMPLER STOPPED

POINT EXTRACTED

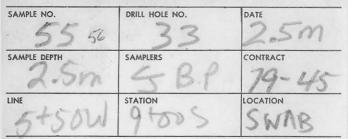
SAMPLER EXTRACTED





19790-88 Ave. R.R.4 Langley,B.C. V3A4P7 530-7772

OVERBURDEN DRILLING LOG



SAMPLE DESCRIPTION

COLOUR	g Ven
TEXTURE	fine availed
SOIL TYPE	Sandy
FRAGMENTS	Swall pebbles
MINERALOXIDE	

DRILLING TIME

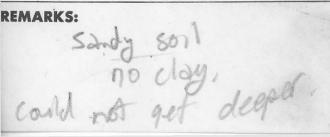
POINT STARTED

SAMPLER STARTED

POINT STOPPED

SAMPLER STOPPED

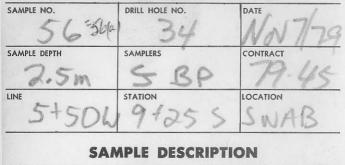
POINT EXTRACTED

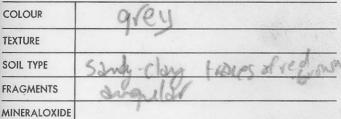




19790-88 Ave. R.R.4 Langley,B.C. V3A4P7 530-7772

OVERBURDEN DRILLING LOG





DRILLING TIME

ball

POINT STARTED

SAMPLER STARTED

POINT STOPPED

SAMPLER STOPPED

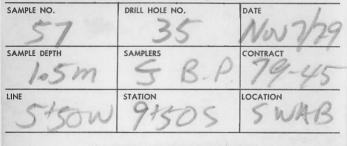
POINT EXTRACTED





19790-88 Ave. R.R.4 Langley,B.C. V3A4P7 530-7772

OVERBURDEN DRILLING LOG



SAMPLE DESCRIPTION

COLOUR	brank-
TEXTURE	five ordersed
SOIL TYPE	Some class of fine soil
FRAGMENTS	dranter
MINERALOXIDE	

DRILLING TIME

POINT STARTED

SAMPLER STARTED

POINT STOPPED

SAMPLER STOPPED

POINT EXTRACTED

SAMPLER EXTRACTED

Liller



19790-88 Ave. R.R.4 Langley,B.C. V3A4P7 530-7772

OVERBURDEN DRILLING LOG

SAMPLE NO.	DRILL HOLE NO.	Nov 7479
SAMPLE DEPTH	SAMPLERS BP	CONTRACT 79-45
LINE GOODW	STATION 9-150 S	LOCATION

SAMPLE DESCRIPTION

COLOUR	brown-green :		
TEXTURE	100		
SOIL TYPE	five growed I clay		
FRAGMENTS	1		
MINERALOXIDE			

DRILLING TIME

POINT STARTED

SAMPLER STARTED

POINT STOPPED

SAMPLER STOPPED

vod could inebole past

POINT EXTRACTED

SAMPLER EXTRACTED

2.5 M.



19790-88 Ave. R.R.4 Langley,B.C. V3A4P7 530-7772

OVERBURDEN DRILLING LOG

SAMPLE NO.	DRILL HOLE NO.	DATE Nov 8/29
SAMPLE DEPTH	SAMPLERS BP	CONTRACT 79-45
line 6 too w	STATION 91255	SWAB

SAMPLE DESCRIPTION

COLOUR	brown
TEXTURE	
SOIL TYPE	Class
FRAGMENTS	0
MINERALOXIDE	

DRILLING TIME

POINT STARTED

SAMPLER STARTED

POINT STOPPED

SAMPLER STOPPED

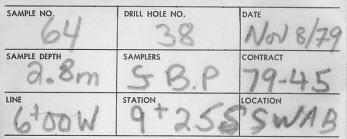
POINT EXTRACTED

SAMPLER EXTRACTED



19790-88 Ave. R.R.4 Langley,B.C. V3A4P7 530-7772

OVERBURDEN DRILLING LOG



SAMPLE DESCRIPTION

COLOUR	brown
TEXTURE	
SOIL TYPE	fine assistione class
FRAGMENTS	drender
MINERALOXIDE	

DRILLING TIME


POINT STARTED

SAMPLER STARTED

POINT STOPPED

SAMPLER STOPPED

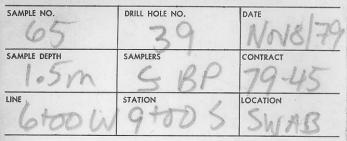
POINT EXTRACTED





19790-88 Ave. R.R.4 Langley,B.C. V3A4P7 530-7772

OVERBURDEN DRILLING LOG



SAMPLE DESCRIPTION

COLOUR	brown		
TEXTURE			
SOIL TYPE	- fine gried		
FRAGMENTS			
MINERALOXIDE			

DRILLING TIME

POINT STARTED

SAMPLER STARTED

POINT STOPPED

SAMPLER STOPPED

POINT EXTRACTED

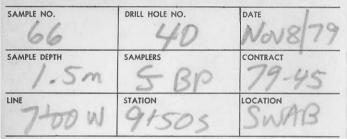
SAMPLER EXTRACTED

REMARKS: Slow dri



19790-88 Ave. R.R.4 Langley,B.C. V3A4P7 530-7772

OVERBURDEN DRILLING LOG



SAMPLE DESCRIPTION

COLOUR	brown	
TEXTURE		
SOIL TYPE	five gamed is.	et
FRAGMENTS		Rast
MINERALOXIDE		

DRILLING TIME

POINT STARTED

SAMPLER STARTED

POINT STOPPED

SAMPLER STOPPED

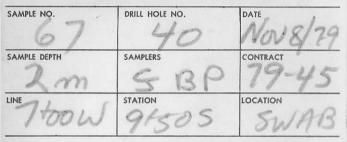
POINT EXTRACTED

SAMPLER EXTRACTED



19790-88 Ave. R.R.4 Langley,B.C. V3A4P7 530-7772

OVERBURDEN DRILLING LOG



SAMPLE DESCRIPTION

COLOUR	brown
TEXTURE	
SOIL TYPE	fine agin-wet - southal
FRAGMENTS	maular
MINERALOXIDE	

DRILLING TIME

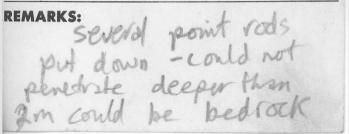
POINT STARTED

SAMPLER STARTED

POINT STOPPED

SAMPLER STOPPED

POINT EXTRACTED





19790-88 Ave. R.R.4 Langley,B.C. V3A4P7 530-7772

OVERBURDEN DRILLING LOG

SAMPLE NO.	DRILL HOLE NO.	DATE
SAMPLE DEPTH	SAMPLERS	CONTRACT 79-45
LINE THOW	station 9+755	SWAB

SAMPLE DESCRIPTION

COLOUR	brown
TEXTURE	
SOIL TYPE	time arrived
FRAGMENTS	Israe mould
MINERALOXIDE	

DRILLING TIME

POINT STARTED

SAMPLER STARTED

POINT STOPPED

SAMPLER STOPPED

POINT EXTRACTED

SAMPLER EXTRACTED

drock



19790-88 Ave. R.R.4 Langley,B.C. V3A4P7 530-7772

OVERBURDEN DRILLING LOG

SAMPLE NO.	DRILL HOLE NO.	DATE Norkhag
SAMPLE DEPTH	SAMPLERS BP	CONTRACT
1400 W	HODO S	SWAB

SAMPLE DESCRIPTION

COLOUR	brown
TEXTURE	
SOIL TYPE	fine avoraed
FRAGMENTS	large argular
MINERALOXIDE	

DRILLING TIME

an diller

POINT STARTED

SAMPLER STARTED

POINT STOPPED

SAMPLER STOPPED

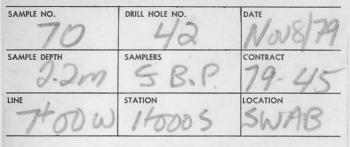
POINT EXTRACTED

SAMPLER EXTRACTED



19790-88 Ave. R.R.4 Langley,B.C. V3A4P7 530-7772

OVERBURDEN DRILLING LOG



SAMPLE DESCRIPTION

COLOUR	brown-grey
TEXTURE	
SOIL TYPE	finearan - some chu
FRAGMENTS	T
MINERALOXIDE	

DRILLING TIME


POINT STARTED

SAMPLER STARTED

POINT STOPPED

SAMPLER STOPPED

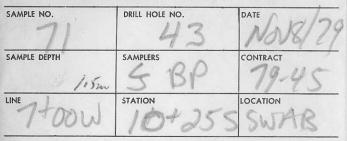
POINT EXTRACTED





19790-88 Ave. R.R.4 Langley, B.C. V3A4P7 530-7772

DRILLING LOG **OVERBURDEN**



SAMPLE DESCRIPTION

COLOUR	brown-grey			
TEXTURE	Ref.	art -	0.	
SOIL TYPE	fine.	avaine	12-50	"Elvis
FRAGMENTS		0	all and	. V~
MINERALOXIDE				

DRILLING TIME

POINT STARTED

SAMPLER STARTED

POINT STOPPED

SAMPLER STOPPED

POINT EXTRACTED

SAMPLER EXTRACTED

point rod into cby - almo ost st - Kahr Sacking not attempt to simple did ZA Y



19790-88 Ave. R.R.4 Langley, B.C. V3A4P7 530-7772

OVERBURDEN DRILLING LOG

SAMPLE NO.	DRILL HOLE NO.	Nov 8 79
SAMPLE DEPTH	SAMPLERS BP	CONTRACT
TSOW	IDt255	SWAB

SAMPLE DESCRIPTION

COLOUR	brown grey		
TEXTURE			
SOIL TYPE	fine grained		
FRAGMENTS			
MINERALOXIDE			

DRILLING TIME

POINT STARTED

SAMPLER STARTED

POINT STOPPED

SAMPLER STOPPED

POINT EXTRACTED





19790-88 Ave. R.R.4 Langley,B.C. V3A4P7 530-7772

OVERBURDEN DRILLING LOG

SAMPLE NO.	DRILL HOLE NO.	DATE Ants 19
SAMPLE DEPTH	SAMPLERS BP	CONTRACT 79-45
LINE	STATION	SWAB

SAMPLE DESCRIPTION

COLOUR	brown grey		
TEXTURE			
SOIL TYPE	fire gram,		
FRAGMENTS	Israe sigular		
MINERALOXIDE			

DRILLING TIME

POINT STARTED

SAMPLER STARTED

POINT STOPPED

SAMPLER STOPPED


POINT EXTRACTED

SAMPLER EXTRACTED



19790-88 Ave. R.R.4 Langley,B.C. V3A4P7 530-7772

OVERBURDEN DRILLING LOG



SAMPLE DESCRIPTION

COLOUR	grey brann	
TEXTURE		Sarres
SOIL TYPE	fine agen	
FRAGMENTS	Israe angular	
MINERALOXIDE	1001	

DRILLING TIME

packe.

POINT STARTED

SAMPLER STARTED

POINT STOPPED

SAMPLER STOPPED

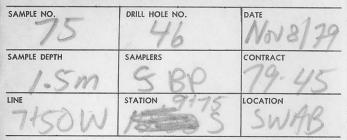
POINT EXTRACTED

SAMPLER EXTRACTED



19790-88 Ave. R.R.4 Langley,B.C. V3A4P7 530-7772

OVERBURDEN DRILLING LOG



SAMPLE DESCRIPTION

COLOUR	aven		
TEXTURE	10	*	
SOIL TYPE	fine		
FRAGMENTS	angular		
MINERALOXIDE			

DRILLING TIME

POINT STARTED

SAMPLER STARTED

POINT STOPPED

SAMPLER STOPPED

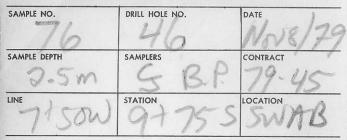
POINT EXTRACTED

SAMPLER EXTRACTED



19790-88 Ave. R.R.4 Langley,B.C. V3A4P7 530-7772

OVERBURDEN DRILLING LOG



SAMPLE DESCRIPTION

COLOUR	Gren
TEXTURE	
SOIL TYPE	fine I some clay
FRAGMENTS	12100 sugalst
MINERALOXIDE	

DRILLING TIME


POINT STARTED

SAMPLER STARTED

POINT STOPPED

SAMPLER STOPPED

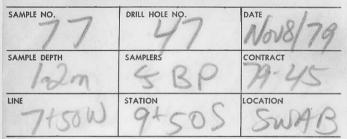
POINT EXTRACTED





19790-88 Ave. R.R.4 Langley,B.C. V3A4P7 530-7772

OVERBURDEN DRILLING LOG



SAMPLE DESCRIPTION

COLOUR	
TEXTURE	
SOIL TYPE	fork
FRAGMENTS	argulal
MINERALOXIDE	

DRILLING TIME

POINT STARTED

SAMPLER STARTED

POINT STOPPED

SAMPLER STOPPED

POINT EXTRACTED

SAMPLER EXTRACTED



19790-88 Ave. R.R.4 Langley,B.C. V3A4P7 530-7772

OVERBURDEN DRILLING LOG

SAMPLE NO.	DRILL HOLE NO.	DATE Nors/79
SAMPLE DEPTH	SAMPLERS SBP	CONTRACT 79-45
LINE 71500	STATION 97505	LOCATION SWAB

SAMPLE DESCRIPTION

COLOUR	
TEXTURE	
SOIL TYPE	Nock .
FRAGMENTS	avereber
MINERALOXIDE	

DRILLING TIME

sign

POINT STARTED

SAMPLER STARTED

POINT STOPPED

SAMPLER STOPPED

POINT EXTRACTED

SAMPLER EXTRACTED